**INTERNATIONAL PACIFIC** 



# Rationalisation of the FISS following the 2014-19 expansion series

Agenda item: 4.2 IPHC-2020-SRB017-06

### Summary

- Background
  - IPHC history of FISS, 1993-2010
  - FISS expansions 2011-19
  - Space-time modelling
  - FISS design objectives
  - Review process
- Proposed FISS designs for 2021-23
  - Evaluation and revision of designs
- Consideration of cost



#### **IPHC FISS**

- Our most important source of data on Pacific halibut
- Provides data for estimating weight and numbers per unit effort (WPUE and NPUE) indices of density and abundance of Pacific halibut
  - Used to estimate stock trends
  - Used to estimate stock distribution
  - Important input in the IPHC stock assessment
- Provides biological data for use in the stock assessment



### **FISS history 1993-2010**

- A standardised FISS has been conducted by the IPHC each year since 1993
  - Standardised for bait and fishing gear
- From 1993-97 coverage was limited and generally restricted to IPHC Regulatory Areas 2B, 2C, 3A and 3B
- The modern FISS design on a 10 nmi grid began in 1998
- By 2001, annual coverage occurred in all IPHC Regulatory Areas
  - Depth range 20-275 fathoms in Gulf of Alaska and Aleutian Islands
  - Depth range 75-275 fathoms along Bering Sea shelf edge



## **FISS history 2011-2019**

- By 2010, data from other sources showed that not all Pacific halibut habitat was covered by the FISS
  - Pacific halibut were present outside the FISS depth range, in both deep and shallow waters
  - All IPHC Regulatory Areas had coverage gaps, even within the standard depth range
- Such unsampled habitat meant there was the potential for bias in estimates derived from FISS data
- This led IPHC staff to propose expanding FISS coverage to include the unsurveyed habitat



## **FISS history 2011-2019**

- Pilot FISS expansions were undertaken in IPHC Regulatory Area 2A in 2011 (deep, shallow waters, other "missing" stations) and 2013 (northern California)
- From 2014-19, a planned program of FISS expansions took place in all IPHC Regulatory Areas as follows (with previously unsampled % of stations):
  - 2014: Regulatory Areas 2A and 4A (42%)
  - 2015: Regulatory Area 4CDE eastern Bering Sea flats
  - 2016: Regulatory Area 4CDE shelf edge (62%)
  - 2017: Regulatory Areas 2A (46%) and 4B (55%)
  - 2018: Regulatory Areas 2B (42%) and 2C (25%)
  - 2019: Regulatory Areas 3A (18%) and 3B (19%)

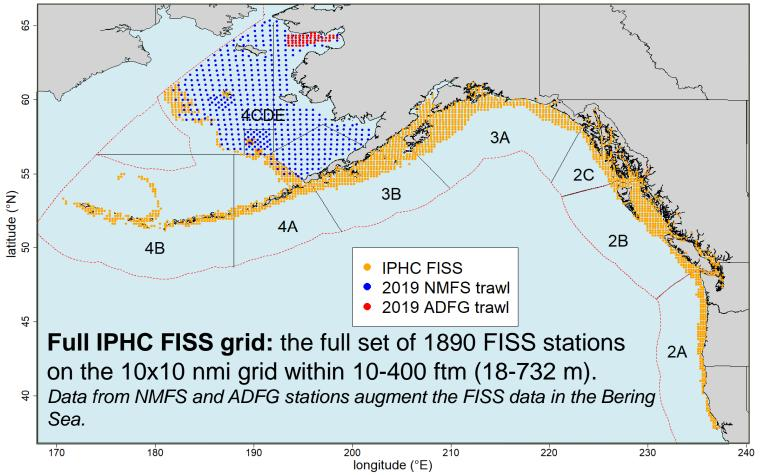


### **FISS history 2011-2019**

- During the expansions, the FISS occupied for the first time 34% of the stations on the full 10 nmi FISS grid that had been previously unsampled
- The result was an improved understanding of Pacific halibut density and distribution
  - Bias was reduced, with indices for several Regulatory Areas being revised upwards or downwards
  - Uncertainty in estimates of WPUE and NPUE was reduced in most Regulatory Areas
  - These improvements were apparent throughout the time series, not only in the year of the expansion
- The resulting expanded grid of 1890 stations has provided a full FISS design from which stations can be selected for sampling in each annual FISS



#### **Full FISS grid**



Slide 8

### **Space-time modelling**

- Space-time modelling of survey data has been used since 2016 to produce WPUE and NPUE estimates
- The modelling has two key purposes:
  - It smooths the data in time and space
    - Makes use of information on spatial and temporal relationships among survey stations to "sort the signal from the noise"
  - It fills in gaps in survey coverage using model predictions, while accounting for uncertainty
    - Gaps previously filled using ad hoc scaling factors based on ratio of averages in surveyed and unsurveyed habitat



#### **Reviews of space-time modelling methods**

 The IPHC's Scientific Review Board (SRB) has repeatedly endorsed the space-time modelling approach, e.g. in 2018:

IPHC-2018-SRB013-R, Para. 10. "NOTING that this is the sixth review of the space-time modelling approach, the SRB reiterated its ENDORSEMENT of the approach as cutting-edge and could be widely used.

- The space-time modelling methods have been published in a peer-reviewed journal:
  - Webster et al. (2020) Monitoring change in a dynamic environment: spatio-temporal modelling of calibrated data from different types of fisheries surveys of Pacific halibut. Can. J. Fish. Aquat. Sci 77(8): 1421-1432



#### **FISS objectives and design layers**

Priority	Objective	Design Layer
Primary	Sample <u>Padific halibut</u> for stock assessment and stock distribution estimation	<ul> <li>Minimum sampling requirements in terms of:</li> <li>Station distribution</li> <li>Station count</li> <li>Skates per station</li> </ul>
Secondary	Long term revenue neutrality	Logistics and cost: operational feasibility and cost/revenue neutrality
Tertiary	<u>Minimize removals</u> , and <u>assist</u> <u>others where feasible</u> on a cost- recovery basis.	Removals: nini nize i mpact on the stock while meeting primary priority Assist: assist others to collect data on a cost- recovery basis
		IPHC pdicies: ad-hoc decisions of the Commission regarding the FISS design



#### **Review process**

- Based on these objectives, the IPHC Secretariat staff developed methods for evaluating potential future FISS designs, and presented proposed designs for review:
  - Evaluation methods were reviewed at SRB014 and SRB016
  - Design proposals for 2020-22 were presented at IM095 and AM096
  - At AM096, Commissioners adopted an enhanced version of one of the proposed designs



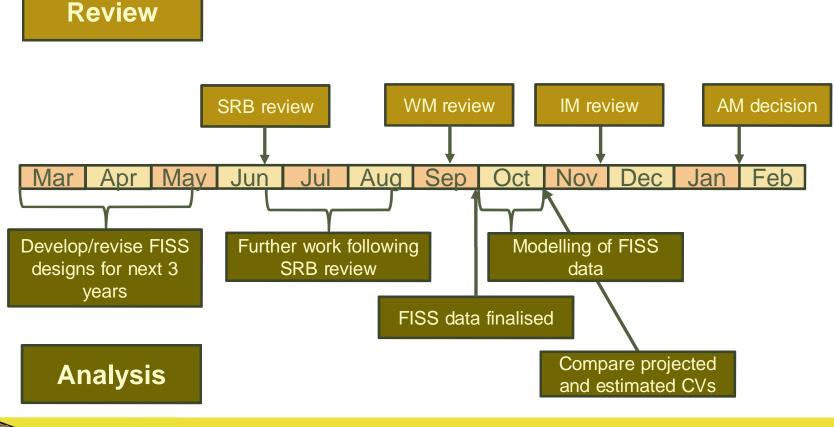
#### **Review process**

- Following the completion of the coastwide FISS expansion efforts, 2019/20 was the first year fully rationalised designs could be proposed
- Beginning in 2020, it is expected that the design proposal and review process going forward will be as follows:
  - IPHC Secretariat present design proposals to the SRB for three subsequent years at the June meeting (✓ completed for 2021-23 designs)
  - First review of design proposals by Commissioners at September work meeting, revised if necessary based on SRB input (

     completed for 2021-23 designs)
  - Presentation of proposed designs at the November Interim Meeting
  - Designs presented and potentially modified at January/February Annual Meeting given Commissioner direction
  - Adopted AM design for current year modified for cost and logistical reasons prior to summer implementation in FISS (February-April)



#### Annual FISS design review/analysis timeline



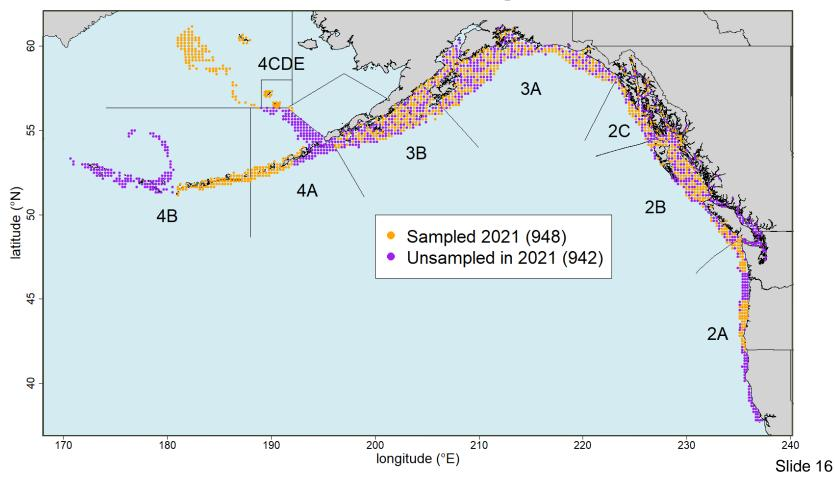
IPHC

#### **Proposed FISS designs for 2021-23**

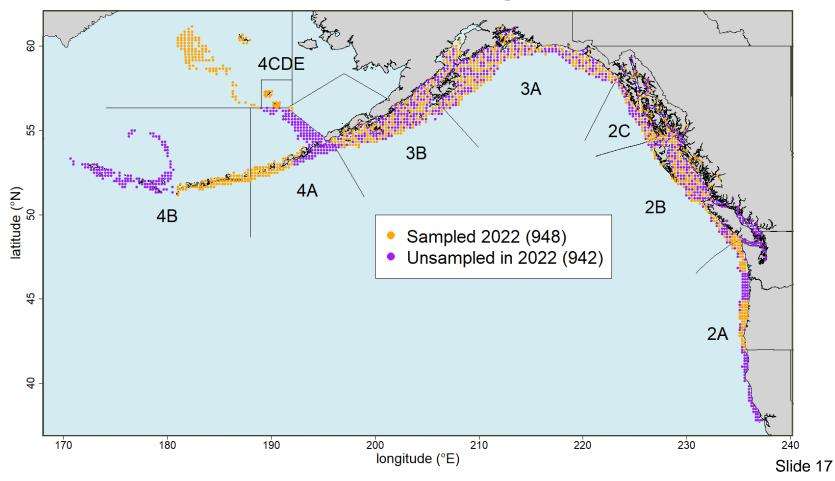
- Due to budgetary constraints and the impact of COVID-19, neither the proposed nor adopted AM096 designs were implemented in 2020
- Instead, sampling was only conducted within the core areas (2B, 2C, 3A and 3B) for the 2020 FISS
- Because of this, our proposal for 2021-23 is to shift the 2020-22 Secretariat-preferred compromise proposal presented at AM096 to instead be implemented in 2021-23
- This design uses efficient subarea sampling in IPHC Regulatory Areas 2A, 4A and 4B, but incorporates a randomized design in IPHC Regulatory Areas 2B, 2C, 3A; and
- It is likely that this design represents the maximum effort that can be deployed outside the core areas in coming years, while still meeting the Secondary Objective.



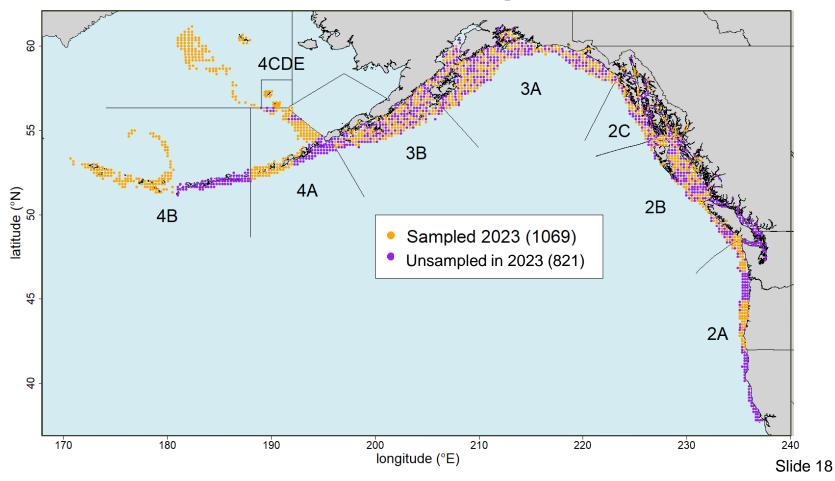
#### **Proposed 2021 FISS design**



#### **Proposed 2022 FISS design**



#### **Proposed 2023 FISS design**



#### **Projected CVs**

• The proposed designs have high sampling rates in Regulatory Areas 2B, 2C, 3A, 3B and 4CDE

- CVs will remain well within targets (15% per Reg. Area)

- Randomised or full sampling designs in these areas will result in unbiased estimation
- In other Reg. Areas we project the following CVs (%) following completion of the 2023 FISS:

Reg. Area	2020	2021	2022	2023
2A	22	13	13	15
4A	16	9	9	10
4B	16	11	10	13



#### **Minimizing bias**

- To minimize bias due to not sampling one or more subareas each year, we selected a sampling frequency that aims to keep the change in biomass proportion of each subarea within 10% between successive sampling years.
  - This is based on estimated changes in WPUE over the 1993-2019 period
- For example, if a subarea's % of its Reg. Area's biomass changed by no more than 8% over 1 or 2 years but by up to 12% over 3 years, we should sample it at least every three years.

#### Maximum expected change in biomass % across all subareas since previous sampling based on proposed 2021-23 designs and no sampling in 2020

2A8%8%10%4A8%8%10%	Reg. Area	2020	2021	2022	2023
	2A	8%	8%	8%	10%
	4A	8%	8%	10%	8%
4B 9% 10% <b>14%</b> 9%	4B	9%	10%	14%	9%



### Annual revision of FISS design proposals

- As new FISS data come in each year, we revise our understanding of the spatial distribution of Pacific halibut.
- Local contraction or expansion of the distribution, or changes in inter-annual variability in subareas, can lead to revisions in the future frequency of FISS sampling in each subarea that will be incorporated into subsequent design proposals.



### **Projected CVs**

 As part of our evaluation of the FISS design process, each year we will compare projected CVs for all sampled IPHC Regulatory Areas with those estimated from the models including the most recent data.

Reg. Area	2020 projected CV	2020 estimated CV
2A	-	21%
2B	6%	TBD
2C	6%	TBD
3A	4%	TBD
3B	10%	TBD
4A	-	24%
4B	-	25%
4CDE	-	TBD



#### **Consideration of cost**

- The proposed FISS designs for 2021-23 incorporate some consideration of cost
  - Logistically efficient subarea designs are proposed in lower-density IPHC Regulatory Areas.
- The goal here was to provide statistically efficient and logistically feasible designs for consideration by the Commission
- The FISS is funded by sales of captured fish and is intended to have long-term revenue neutrality, meaning that any design must also be evaluated in terms of the following factors:
  - Expected catch of Pacific halibut
  - Expected Pacific halibut sale price
  - Charter vessel costs, including relative costs per skate and per station
  - Bait costs
  - IPHC Secretariat costs



#### **Consideration of cost**

- Balancing these factors may result in modifications to the design proposals:
  - e.g. may need to increase sampling effort in high-density regions and decrease effort in low density regions
- At present, with stocks near historic lows and low prices for fish sales, the current funding model may require that some low-density habitat be omitted from the design entirely, as occurred in 2020
- This will have implications for data quality, particularly if such reductions in effort relative to proposed designs continue over multiple years.



#### Recommendations

That the Scientific Review Board:

- 1) NOTE paper IPHC-2020-SRB017-06 that provides background on and review the methods for the IPHC's Fishery-Independent Setline Survey (FISS) rationalisation following the 2014-19 expansions series of the FISS, along with discussion of the resulting FISS design proposals for the 2020-22 period and presentation of the proposed designs for 2021-23;
- 2) ENDORSE the final 2021 FISS design;
- **3)** Provisionally **ENDORSE** the 2022 and 2023 FISS design proposals, recognizing that these will be reviewed again at subsequent SRB meetings.



#### **INTERNATIONAL PACIFIC**





INTERNATIONAL PACIFIC HALIBUT COMMISSION

